

Steven L. Beshear Governor Frankfort, Kentucky 40622 www.transportation.ky.gov/

Michael W. Hancock, P.E. Secretary

July 31, 2013

CALL NO. 100 CONTRACT ID NO. 131011 ADDENDUM # 1

Subject: Barren County, NHPP 0652 (088)

Letting August 16, 2013

(1) Revised - Plan Sheet - R1

Proposal revisions are available at $\underline{\text{http://transportation.ky.gov/Construction-}}$ Procurement/.

Plan revisions are available at http://www.lynnimaging.com/kytransportation/.

If you have any questions, please contact us at 502-564-3500.

Sincerely,

Ryan Griffith Acting Director

Division of Construction Procurement

RG:ks

Enclosures



INDEX OF SHEETS DESCRIPTION

LAYOUT SHEET TYPICAL SECTIONS-SUMMARY OF QUANTITIES GENERAL NOTES SHEET PLAN AND PROFILE SHEETS

RIGHT OF WAY SUMMARY SHEETS RIGHT OF WAY STRIP MAP SHEETS COORDINATE CONTROL SHEET TRAFFIC CONTROL SHEETS
EROSION CONTROL SHEETS
PAVEMENT STRIPING SHEETS
GEOTECHNICAL SHEETS
PIPE DRAINAGE SHEETS

CROSS SECTION SHEETS

TRAFFIC PLANS

50 TOTAL SHEETS (R) ROADWAY

(T) TRAFFIC (X) CROSS SECTION 34

SHEETS NOT INCLUDED IN TOTAL SHEETS

R2A-R2G, R21A, R21B

T1 - T30

STANDARD DRAWINGS

RBC-001-10	RDB-270-08	RDX-230
RBC-002-02	RDB-271-04	RFW-005-07
RBC-003-07	RDB-272-06	RGS-001-06
RBI-001-10	RDB-273-05	RGS-002-05
RBI-002-06	RDB-410-05	RPM-100-09
RBI-002-06 RBM-115-09 RBM-130-04 RBR-001-11 RBR-010-05 RBR-015-04 RBR-016-04 RDB-001-11	RDB-410-03 RDD-040-04 RDI-001-09 RDI-020-08 RDI-025-04 RDI-021 RDX-005-02 RDX-060-03 RDX-210-02 RDX-220-04	RPM-110-06 RPM-170-08 RRP-001-04 TPM-100-02 TPM-120-02 TPM-125-02 TPM-145-02 TTC-155-01

NUMBER OF STANDARD DRAWINGS: 40

BEFORE YOU DIG —

The contractor is instructed to call 1-800-752-6007 to reach KY 811, the one-call system for information on the location of existing underground utilities. The call is to be placed a minimum of two (2) and no more than ten (10) business days prior to excavation. The d contractor should be aware that owners of underground facilities are not required to be members of the KY 811 one-call Before-U-Dig (BUD) service. The contractor must coordinate excavation with the utility owners, including those whom do not subscribe to KY 811. It a may be necessary for the contractor to contact the County Court Clerk to determine what utility companies have facilities in the area. h

DESIGN CRITERIA

CLASS OF HIGHWAY _ TYPE OF TERRAIN _ DESIGN SPEED _ REQUIRED NPSD _	MINOR ARTERIAL ROLLING 45 MPH 360' N/A
REQUIRED PSD _	IV A
LEVEL OF SERVICE _ ADT PRESENT (2005	13,580
ADT FUTURE (2025	, 20,200
DHV	2,060
D %	
T % 12% AD	T 8% DHV

GEOGRAPHIC COORDINATES

LATITUDE 37 DEGREES 08 MINUTES 07 SECONDS NORTH LONGITUDE 85 DEGREES 58 MINUTES 36 SECONDS WEST

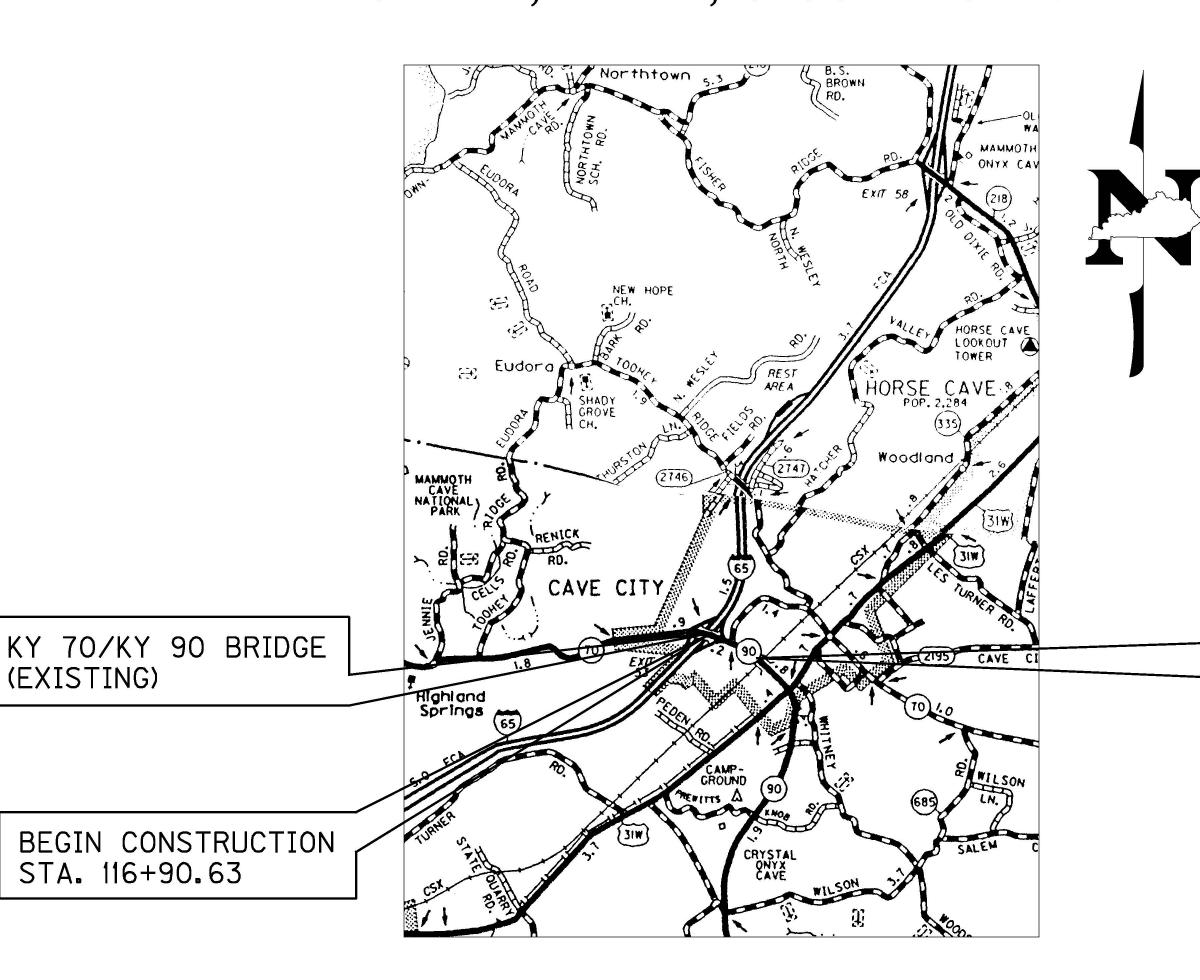
DESIGNED

0%
N/A

COMMONWEALTH OF KENTUCKY DEPARTMENT OF HIGHWAYS

PLANS OF PROPOSED PROJECT

BARREN COUNTY KY 70 /KY 90 NHPP 0652 (088) GRADE, DRAIN, & SURFACING



THIS PROJECT IS OFF THE NATIONAL HIGHWAY SYSTEM

COUNTY OF

3-13.20

FROM STA. 116+90.63 TO STA. 124+98.99 THIS PROJECT IS A FULLY CONTROLLED ACCESS HIGHWAY.

FROM STA. 124+98.99 TO POE THIS PROJECT IS A PARTIALLY CONTROLLED ACCESS HIGHWAY. ACCESS SHALL BE PROVIDED ONLY WHERE SPECIFICALLY INDICATED ON PLANS.

END CONSTRUCTION STA. 146+45.61

GRADE, DRAIN & SURFACING PLANS

4-12-13

2 MILE GRAPHIC SCALE IN FEET

LAYOUT MAP

											NUMBER: ——'`
KY 70 / KY 90	i		RAMPS		1						LETTING DATE:
GTH <u>2,954.98</u> LIN. FT. <u>0.560</u>	MILES	LENGTH	429.32 LIN. FT	0.081 MILES	LENGTH	LIN. FT		LENGTH	LIN. FT		
D FOR EQUALITIES	LIN. FT.	ADDED DEDUCTED	FOR EQUALITIES	LIN. FT.	ADDED DEDUCTED	- FOR EQUALITIES	LIN. FT.	ADDED	- FOR EQUALITIES	LIN. FT.	
NOT INCLUDED		_	NOT INCLUDE		_	NOT INCLUDED			NOT INCLUDED)	RECOMMENDED BY:
ROAD CROSSINGS NO	LIN. FT.	RAILROAD (CROSSINGS NO	LIN. FT.	RAILROAD	CROSSINGS NO			CROSSINGS NO	LIN. FT.	
OGES	LIN. FT.	BRIDGES _		LIN. FT.	BRIDGES _		LIN. FT.	BRIDGES _		LIN. FT.	
										_	
		-									PLAN APPROVED BY:


KENTUCKY DEPARTMENT OF HIGHWAYS **COUNTY OF**

BARREN

	ITEM NO.	3-13.20
	PROJECT	FD52 005 0065 052-053
	NUMBER:	NH 0652 (086)
	LETTING D	ATE:
S		
FT.		YE Jim Hudson DATE: 4-12-13
FT. FT.	RECOMMENDED B	Y: DATE:

STATE HIGHWAY ENGINEE

PREPARED BY
PALMER ENGINEERING COMPANY **400 SHOPPERS DRIVE** WINCHESTER, KENTUCKY 40392-0747



Digitally signed by Stephen D Sewe DN: cn=Stephen D Sewell, o=Palme Date: 2013-03018 d 55271 AT 04:00 L

SHEETS NOT INCLUDED IN TOTAL SHEETS

R2A-R2G, R21A, R21B

STANDARD DRAWINGS RDB-270-08 RDB-271-04

RDX-230 RFW-005-07 RGS-001-06 RDB-272-06 RDB-273-05 RGS-002-05 RPM-100-09 RDB-410-05 RDD-040-04 RPM-110-06 RDI-001-09 RRP-001-04 RDI-020-08 TPM-100-02 RDI-025-04 RDI-021 TPM-120-02 RDX-005-02 TPM-125-02 RDX-060-03 RDB-001-11 RDX-210-02

BEFORE YOU DIG ——

NUMBER OF STANDARD DRAWINGS: 40

The contractor is instructed to call 1-800-752-6007 to reach KY 811, the one-call system for information on the location of existing underground utilities. The call is to be placed a minimum of two (2) and no more than ten (10) business days prior to excavation. The d contractor should be aware that owners of underground facilities are not required to be members of the KY 811 one-call Before-U-Dig (BUD) service. The contractor must coordinate excavation with the utility owners, including those whom do not subscribe to KY 811. It a may be necessary for the contractor to contact the County Court Clerk to determine what utility companies have facilities in the area. h

DESIGN CRITERIA

CLASS OF HIGHWAY _	MINOR ARTERIAL	
TYPE OF TERRAIN _	ROLLING	
DESIGN SPEED _	45 MPH	
REQUIRED NPSD _	360′	
REQUIRED PSD _	N/A	
LEVEL OF SERVICE _		
ADT PRESENT (2005	, 13,580	
ADT FUTURE (2025	20,200	
DHV	2,060	
D %	•	
T % 12% AD	T 8% DHV	

GEOGRAPHIC COORDINATES

LATITUDE 37 DEGREES 08 MINUTES 07 SECONDS NORTH LONGITUDE 85 DEGREES 58 MINUTES 36 SECONDS WEST

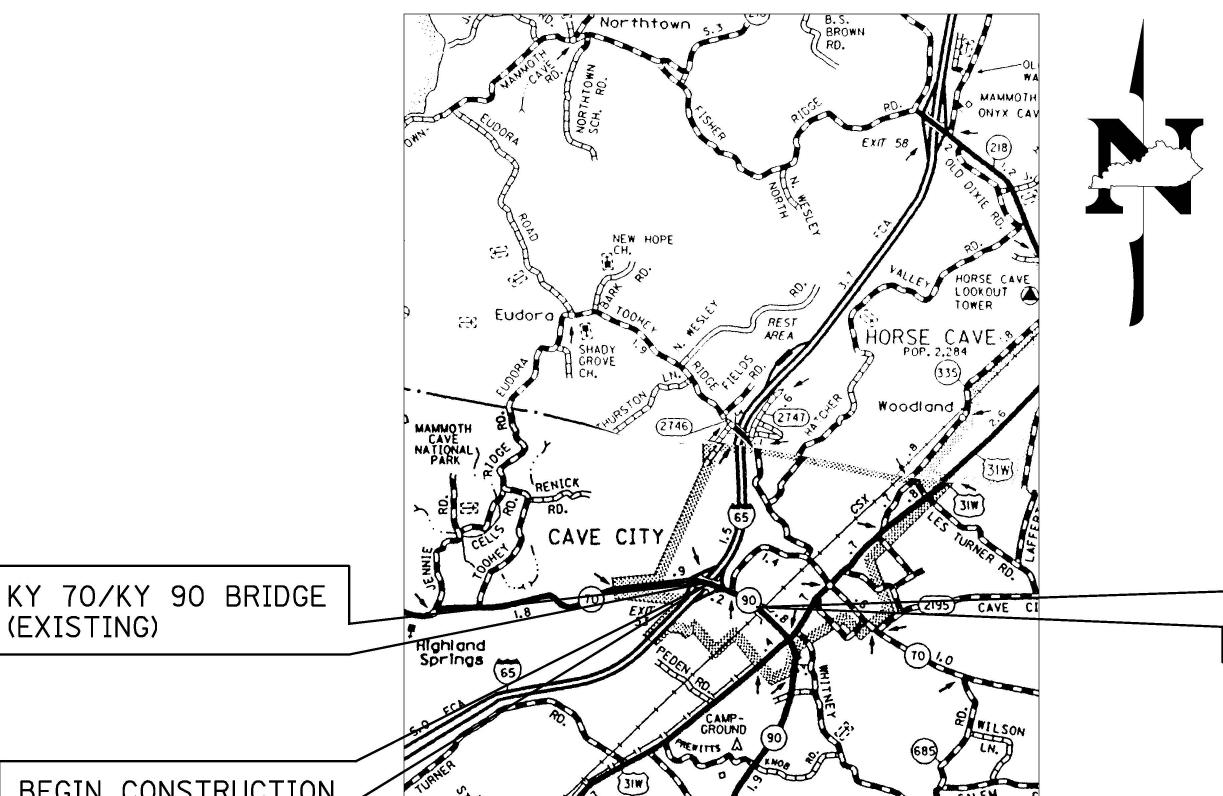
DESIGNED

% RESTRICTED SD	0%
LEVEL OF SERVICE	
	N/A
MAX. DISTANCE W/O PASSING	N/A

COMMONWEALTH OF KENTUCKY DEPARTMENT OF HIGHWAYS

PLANS OF PROPOSED PROJECT

BARREN COUNTY KY 70 /KY 90 NHPP 0652 (088) GRADE, DRAIN, & SURFACING



THIS PROJECT IS OFF THE NATIONAL HIGHWAY SYSTEM

ITEM NO.

3-13.20

REVISED 7-31-13

COUNTY OF

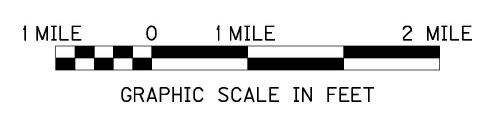
SHEET NO.

FROM STA. 116+90.63 TO STA. 124+98.99 THIS PROJECT IS A FULLY CONTROLLED ACCESS HIGHWAY.

FROM STA. 124+98.99 TO POE THIS PROJECT IS A PARTIALLY CONTROLLED ACCESS HIGHWAY. ACCESS SHALL BE PROVIDED ONLY WHERE SPECIFICALLY INDICATED ON PLANS.

END CONSTRUCTION STA. 146+45.61

GRADE, DRAIN & SURFACING PLANS



LAYOUT MAP

								NUMBER:
KY 70 / KY 90	Î	RAMPS		1	ĺ	1		LETTING DATE:
NGTH 2,954.98 LIN. FT. 0.560	_MILES	LENGTH 429.32 LIN. FT. 0.081	_MILES	LENGTHLIN. FT	0.2000	LENGTHLIN. FT	MILES	
ED FOR EQUALITIES	_LIN. FT.	ADDED FOR EQUALITIES	_LIN. FT.	ADDED FOR EQUALITIES	LIN. FT.	ADDED FOR EQUALITIES	LIN. FT.	
NOT INCLUDED		NOT INCLUDED		NOT INCLUDED		NOT INCLUDED		RECOMMENDED BY:
LROAD CROSSINGS NO	_LIN. FT.	RAILROAD CROSSINGS NO	_LIN. FT.	RAILROAD CROSSINGS NO	LIN. FT.	RAILROAD CROSSINGS NO	LIN. FT.	
DGES	_LIN. FT.	BRIDGES	_LIN. FT.	BRIDGES	LIN. FT.	BRIDGES	LIN. FT.	
							±	
					-		_	PLAN APPROVED BY:
	,							


KENTUCKY DEPARTMENT OF HIGHWAYS **COUNTY OF**

BARREN

	ITEM NO. PROJECT NUMBER:	3-13.20 FD52 005 0065 052-053 NH 0652 (086)
	LETTING D	DATE:
Т.	RECOMMENDED B	Jim Hudson PROJECT MANAGER DATE: 4-12-13

STATE HIGHWAY ENGINEE

PREPARED BY
PALMER ENGINEERING COMPANY **400 SHOPPERS DRIVE** WINCHESTER, KENTUCKY 40392-0747



4-12-13

Digitally signed by Stephen D Sewe DN: cn=Stephen D Sewell, o=Palme Date: 2013-03018 d 55271 AT 04:00 L

BEGIN CONSTRUCTION STA. 116+90.63

(EXISTING)